GROUNDWATER RECHARGE AND DISCHARGE

Seth Rose

Georgia State University, Atlanta, USA

Keywords: groundwater recharge, groundwater discharge, artificial recharge, groundwater budgets, groundwater overdraft, springs, chloride mass balance, geophysical methods

Contents

1. Introduction: Overview of Groundwater Recharge and Discharge

- 1.1. Recharge, Discharge, and the Hydrological Cycle
- 1.2. Recharge and Discharge in Unconfined and Confined Aquifers
- 1.2.1. Unconfined (Surficial) Aquifers
- 1.2.2. Confined Aquifers
- 1.3. Effects of Climate on Recharge
- 1.3.1. Paleorecharge
- 1.3.2. Summary of Principal Factors Affecting Recharge
- 2. Artificial Recharge
- 2.1. Overview
- 2.1.1. Summary of Methods
- 2.2. Geological and Hydrological Considerations
- 3. Physical Methods for Quantifying Recharge Rates
- 3.1. Water-Balance Methods
- 3.2. Physical and Geophysical Methods of Measuring Recharge
- 4. Chemical and Isotopic Methods for Quantifying Recharge Rates and Identifying Recharge Areas
- 4.1. Chloride-Mass Balance Method
- 4.2. Stable Isotopes
- 4.3. Radioactive Isotopes
- 4.3.1. Tritium and Chloride-36
- 4.3.2. Tritium–Helium Method
- 4.3.3. Carbon-14
- 5. Calculating Recharge and Discharge Rates Using Analytical Expressions, Groundwater Flow Models, and Flow Nets
- 6. Natural Discharge
- 6.1. Discharge to Springs
- 6.1.1. Types of Springs
- 6.2. Groundwater Discharge to Lakes or Playas
- 6.3. Discharge to Streams
- 7. Groundwater Discharge to Wells and Galleries
- 7.1. Wells
- 7.2. Galleries
- 7.3. Groundwater Overdraft
- 8. Future Concerns and Directions

Glossary

Bibliography

Biographical Sketch

Summary

Groundwater recharge and discharge are important—although typically inconspicuous-aspects of the global hydrological cycle. Recharge involves the downward movement and influx of groundwater to an aquifer; discharge involves the upward movement and outflux of groundwater from an aquifer. Recharge and discharge activities are usually spatially limited to a small portion of an aquifer. The most common recharge areas are hills, updip outcrops or erosional exposures of confined aquifers, alluvial fans along mountain fronts, and ephemeral stream bottoms in dry regions. Common natural discharge areas include perennial stream valleys in humid regions, swamps, springs, lakes, and the oceans. Climatic factors are the key influences on groundwater recharge; in that only a small percentage of rainfall results in recharge in arid and semiarid climates.

Recharge rates are difficult to calculate. However, numerous estimates have been made by various techniques that include water-balance computations, geophysical measurements that trace the movement of water in the shallow subsurface, and various chemical (notably chloride mass balances) and isotopic methods. Human activity has a great influence upon recharge, discharge, and groundwater flow. Artificial recharge involves the deliberate emplacement of water underground, and allows for the storage of large volumes of water that can be used during periods of hydrological deficit. Groundwater pumping, often necessary for irrigation and municipal water supplies, can lead to significant problems such as land subsidence and the alteration of groundwater flow directions when "overdraft" occurs.

1. Introduction: Overview of Groundwater Recharge and Discharge

Groundwater recharge and discharge are important aspects of the global hydrological cycle and are critical to the analysis of groundwater flow systems and water budgets. *Recharge* is the replenishment of groundwater by the downward infiltration of precipitation, or by water that was temporarily stored on the Earth's surface. *Natural recharge* occurs without influence or enhancement by humans, while *artificial recharge* occurs as the result of deliberate or inadvertent human activity, such as the direct injection of water into the subsurface or irrigation. *Discharge* represents the upward outflow of groundwater from the subsurface that occurs naturally or as the result of human activity, notably well pumping. Both groundwater recharge and discharge are usually spatially limited, and therefore may not be nearly as conspicuous as other aspects of the hydrological cycle.

Practically all groundwater that is used by human beings originates from the atmosphere or has a "meteoric" origin, and the principal source of natural recharge is precipitation that falls directly on the Earth's surface. Groundwater is induced to discharge from wells, and discharges naturally from the subsurface to oceans, springs, lakes, rivers ("gaining streams"), swamps, and other wetlands. Hence, groundwater discharge can represent a significant control over ecosystems. Groundwater may also return to the atmosphere directly by evaporation within the soil and by transpiration through vegetation, but these processes are not formally considered as discharge. Without human intervention discharge rates often approximate to recharge rates, and hence a balance or equilibrium is achieved between influxes and outfluxes to the subsurface water budget (see Section 3.1). However, "overdrafts" resulting from human exploitation of groundwater resources can lead to declining water levels (thereby raising pumping costs), hydrostatic pressure reductions, and other related problems such as land subsidence (see Section 7.3).

1.1. Recharge, Discharge, and the Hydrological Cycle

Almost all groundwater, including deep hydrothermal water, can be traced to local precipitation sources. However, only a small percentage of rainfall or snowfall will infiltrate below the Earth's surface to recharge aquifers. Some of the precipitation is blocked by tree cover (interception), while most is returned to the atmosphere as water vapor (evaporation or "evapotranspiration" if the liquid is converted to vapor through vegetation).

Most of the water reaching the Earth's surface that does not evaporate will return to the ocean directly through surface water runoff. The small portion of water remaining will infiltrate the subsurface where it may evaporate, become temporarily stored in the soil, flow to streams prior to reaching the water table (a process termed "interflow"), or eventually *recharge* the groundwater reservoir by reaching the water table (Figure 1).

The hydrological cycle can be quantified in its simplest form using the following mass balance expression:

Precipitation = Actual Evapotranspiration + Runoff + Infiltration (1)

This is a steady state equation that implies no water is held in storage on the Earth's surface, and that the outflux is equivalent to the influx. The major complication is that a significant amount of water that infiltrates the shallow subsurface is discharged through river basins and subsequently becomes a component of stream runoff (Figure 1).

Therefore, runoff and infiltration are interlinked and are often not independent variables. Evapotranspiration rates act as a major control upon runoff and infiltration, and ultimately upon recharge. The greater the percentage of water that evaporates or transpires through plants, the lower the runoff and recharge. Water management schemes must therefore consider the effects of plants on groundwater replenishment.

Numerous investigations have concluded that the removal of vegetation results in increased recharge. For example, it has been observed that clearing of the native *Eucalyptus* vegetation in semiarid South Australia resulted in an increase of recharge of as much as 50 millimeters per year.

Deforestation resulted in an increase of approximately twice the normal rate of recharge in the east African Victoria Nile basin. However, many would regard deforestation as a deliberate means to increase groundwater recharge as a dubious water management "strategy."

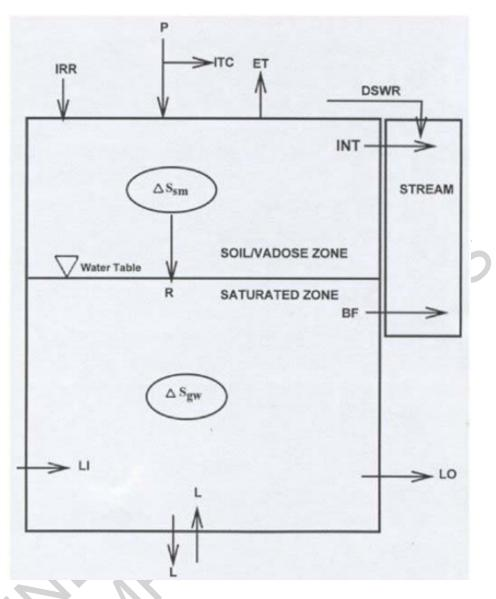
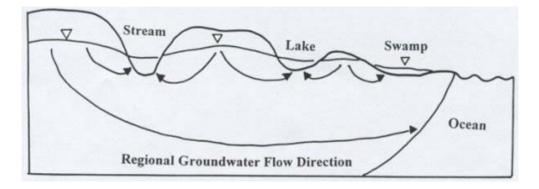
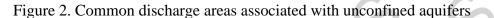


Figure 1. Hydrological fluxes on the Earth's surface and in the shallow subsurface. P = precipitation; IRR = irrigation; ET = evapotranspiration; DSWR = direct surface water runoff; ITC = interception; INF = infiltration; R = recharge; INT = interflow; ΔS_{sm} = changes in soil moisture storage; BF = baseflow; LO = lateral outflow; LI = lateral inflow; L = vertical leakance; and ΔS_{gw} = changes in saturated groundwater storage. (See Eqs. 1–7 and related discussion.)

Groundwater bodies do not typically act as stagnant reservoirs, with the possible exception of some water stored in deep sedimentary basins such as the Great Artesian Basin in Australia. Groundwater will eventually discharge to river basins and oceans as "baseflow": this probably represents the least-observed aspect of the hydrological cycle, although an estimated 2300 km³ of groundwater discharges directly to the oceans annually. Groundwater also emerges at localized points on the Earth's surface known as *springs* (Section 6.1). Multiple springs or more diffuse outcrops of groundwater on the Earth's surface create the conditions for the formation of swamps and other wetlands.

Groundwater that discharges to lakes, river basins, wetlands, or the oceans (Figure 2) ultimately evaporates and enters the hydrological cycle once again.





1.2. Recharge and Discharge in Unconfined and Confined Aquifers

1.2.1. Unconfined (Surficial) Aquifers

Groundwater can directly infiltrate an unconfined aquifer from the Earth's surface and gravitate towards the water table: hence, recharge represents "a net downward vertical influx" of water to the water table. Recharge areas are most rigorously defined as those regions in which there exists a downward component to groundwater flow lines (Figure 3), and this flow is directed *away* from the water table. Not all water that passes below the Earth's surface will reach the water table. Some moisture is stored within a soil horizon where it can return to the atmosphere through evapotranspiration before reaching the water table. In order for water to gravitate, soil pores must become nearly filled with water, or reach *field capacity*. This is necessary in order to overcome the often-high tension or capillary force (upward force opposed to gravity) within the vadose zone. Antecedent rainfall and soil moisture conditions become a factor here, in that soil tension is greater during drying than wetting; hence recharge is enhanced by soils that are wet prior to a given rainfall event. Because of these considerations recharge is usually an intermittent, rather than a continuous, process that is limited to periods of excessive rainfall that leave the soil wet.

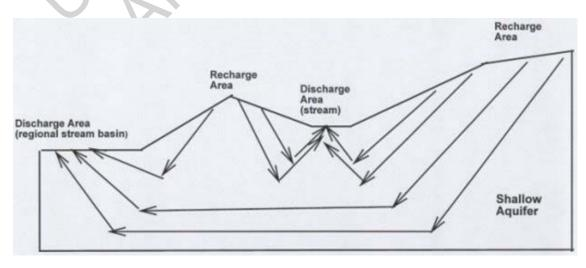


Figure 3. Idealized flow in lines a shallow groundwater flow system. Note that flow lines have a vertical downward component below recharge areas and a vertical upward component in discharge areas: they are near-horizontal throughout most of the extent of the aquifer.

Most (but not all) recharge areas are located below topographically raised areas (for example, hills), making the water table profile a subdued image of the surface topography. Multiple groundwater flow paths can be taken from a given recharge area, including short and shallow paths to local tributaries and longer deeper paths to regional stream basins. In regions underlain by moderately soluble rock such as limestone (like the Mammoth Cave region in Kentucky, USA), recharge is often more diffuse and not limited to any specific set of topographic locations. Artificial topographic features such as landfills can act as local recharge areas, with obvious deleterious effects upon groundwater quality.

Groundwater discharge occurs within unconfined aquifers where groundwater flow lines have a net vertical upward component as they emerge toward the Earth's surface. In contrast to recharge areas, discharge areas are often located in topographic lows such as stream valleys, lakes, and swamps. To reiterate, recharge is defined by the *downward* movement of groundwater while discharge is characterized by the *upward* movement of groundwater. Given a sufficiently deep and expansive aquifer, however, groundwater flow is neither upward nor downward throughout most of the extent of the flow system (Figure 3).

1.2.2. Confined Aquifers

Recharge and discharge processes are generally less amenable to direct observation or study in confined aquifers than in unconfined aquifers. The most common type of recharge area associated with confined aquifers is at an *outcrop* area where the aquifer emerges upon the Earth's surface, either at an updip location or where erosion has removed part of the overlying confining unit (Figure 4). Recharge at these locations is very similar to recharge of unconfined aquifers in that the top of the aquifer is exposed at the Earth's surface. An example of where this occurs is the "Fall Line" of the southeastern United States, where the Cretaceous and Tertiary aquifers of the coastal plain are recharged from a regional outcrop area. Numerous aquifers in the midwestern United States are recharged from outcrop areas along the eastern flank of the Rocky Mountains.

In many cases confining beds are not laterally extensive, and recharge occurs through hydraulic contact with the overlying unconfined aquifer. Recharge to confined aquifers also occurs through the bases of sinkholes, lakes, and storage reservoirs, providing that the bottoms of these features are in contact with the confined aquifer and that the hydraulic head associated with these features is greater than that of the underlying aquifer. If the hydraulic head of the confined aquifer is greater than that associated with sinkholes, lakes, and reservoirs, the latter features become loci for groundwater discharge. From these considerations, it is obvious that the quality of surface water providing recharge—both in terms of its natural water chemistry and any possible pollutants that might be incorporated—can ultimately affect the suitability of groundwater as a drinking-water source.

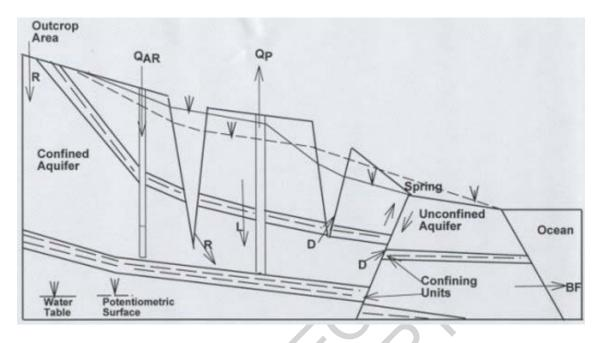


Figure 4. Groundwater recharge and discharge in an idealized confined aquifer. $R = recharge; D = discharge; Q_{AR} = artificial recharge; Q_P = pumping; L = leakance; BF$ = base flow. Note that groundwater in the confined aquifer can recharge the unconfined aquifer when the elevation of the potentiometric surface is greater than that of the water table. If the water table elevation is greater than that of the potentiometric surface, the unconfined aquifer can recharge the confined aquifer.

Groundwater can both enter and leave a confined aquifer deep below the Earth's surface, passing through openings (typically fractures) in the overlying or underlying confining beds. This is a processes termed *leakance* (Figure 4) and is controlled by the hydraulic head values of both the confined aquifer and the overlying and underlying aquifers.

If the hydraulic head is greater in the confined aquifer than in the overlying or underlying aquifers, groundwater can leak or flow through the confining layer to these aquifers.

Conversely, if the hydraulic head of an overlying or underlying aquifer is greater than the head within the confined aquifer, water from these aquifers can then recharge the confined aquifer.

Leakance has been inferred to occur through fractures within Cretaceous shale beds that overlie the Dakota Sandstone east of the Rocky Mountains in the United States. In most cases leakance represents a slow diffusive movement of groundwater between rock formations, and as such it is very difficult to directly observe.

Groundwater can also discharge from a confined aquifer through faults and wells (Figure 4).

- -
- -
- -

TO ACCESS ALL THE **29 PAGES** OF THIS CHAPTER, Visit: http://www.eolss.net/Eolss-sampleAllChapter.aspx

Bibliography

American Society of Civil Engineers. (1996). *Hydrology Handbook*, 2nd edn., 784 pp. New York: American Society of Civil Engineers. [A comprehensive and authoritative overview of hydrological science for scientists and engineers.]

Appleyard S. (1995). The impact of urban development on recharge and groundwater quality in a coastal aquifer near Perth, Western Australia. *Hydrogeology Journal* **3**, 65–75. [Discusses the relationship between urbanization and groundwater recharge in a semi-arid region.]

Bouwer H. (1998). Predicting infiltration and mounding, and managing soil problems. *Artificial recharge of groundwater* (ed. J.H. Peters), pp. 149–154. Rotterdam, the Netherlands: Balkema. [Discusses many important aspects of natural and artificial recharge, including climatic effects.]

Bredehoeft J. (1997). Safe yield and water budget myth. *Ground Water* **35**, 929. [Editorial discusses the potential negative effects of groundwater withdrawal on streamflow.]

Cambareri T.C. and Eichner E.M. (1998). Watershed delineation and groundwater discharge to a coastal embayment. *Ground Water* **36**, 626–634. [Discusses how lakes and embayments act as regional "sinks" for groundwater flow systems.]

Cherkaur D.S. and McKregan P.F. (1991). Ground-water discharge to lakes: focusing embayments. *Ground Water* **29**, 72–81. [Documents the relationship between a groundwater flow system and Lake Michigan.]

Cook P.G. and Kilty S. (1992). A helicopter-borne electromagnetic survey to delineate groundwater recharge rates. *Water Resources Research* 28, 2953–2961. [Describes a geophysical method of quantifying recharge rates and discusses the effects of vegetation removal on recharge rates in semiarid South Australia.]

Daniels D.P., Fritz S.J. and Leap D.I. (1991). Estimating recharge rates through unsaturated glacial till by tritium tracing. *Ground Water* **29**, 26–34. [Discusses the use of tritium and stable isotopes to develop an understanding of recharge in a common aquifer type found in the midwestern United States.]

Davis S.N. and DeWeist R.J.M. (1966). *Hydrogeology*, 463 pp. New York: Wiley. [A classic text; has an in-depth discussion of the hydrogeology of "gaining" and "losing" streams.]

Delcore M.R. and Larson G.J. (1987). Application of the tritium interface method for determining recharge rates to unconfined drift aquifers II. non-homogenous case. *Journal of Hydrology* **91**, 73–81. [Provides the basic mathematical description of the "interface" method and how it can be used for estimating recharge rates.]

Domenico P.A. and Schwartz F.W. (1998). *Physical and Chemical Geology*, 2nd edn., 506 pp. New York: Wiley. [A very widely-used and comprehensive modern hydrogeology text.]

Durazo J. and Farvolden R.N. (1989). The groundwater regime of the Valley of Mexico from historic evidence and field observations. *Journal of Hydrology* **112**, 171–190. [Discusses the significant impact groundwater withdrawal has had on reversing the natural hydraulic gradient. allowing poor-quality water to flow to the Earth's surface.]

Ericksson E. and Khunaksem V. (1969). Chloride concentrations in groundwater, recharge and rate of deposition of chloride in the Israel Coastal Plain. *Journal of Hydrology* **7**, 178–197. [Pioneering article describing the chloride mass balance method.]

Ekwurzel B., Schlosser P., Smethie W.M., Plummer L.N., Busenberg E., Michel R.L., Weppernig R. and Stute M. (1994). Dating of shallow groundwater: Comparison of transient tracers ³H/³He, chlorofluorocarbons, and ⁸⁵Kr. *Water Resources Research* **30**, 1693–1708. [A comprehensive discussion of modern geochemical methods for tracing the movement of groundwater in the shallow subsurface.]

Fetter C.W. (1994). *Applied Hydrogeology*, 3rd edn., 691 pp. Englewood Cliffs, NJ: Prentice-Hall. [A popular modern text that describes one-dimensional differential equations used to calculate recharge rates and gives block diagrams of common spring types.]

Freeze R.A and Cherry J.A. (1979) *Groundwater*, 604 pp. Englewood Cliffs, NJ: Prentice Hall. [One of the most cited hydrogeology texts, with a thorough description of flow nets.]

Ghassemi F., Jakeman A.J. and Thomas G.A. (1989). Estimation of vertical recharge via mathematical models of groundwater flow. *Groundwater Recharge*. (ed. M.L. Sharma), 139–154, Rotterdam, the Netherlands: Balkema. [Provides a mathematical description of how transient groundwater flow equation is modified to include recharge and discharge rates.]

Girard P., Hillaire-Marcel C. and Oga M.S. (1997). Determining the recharge mode of Sahelian aquifers using water isotopes. *Journal of Hydrology* **197**, 189–202. [Provides an example of how stable isotopes can be used to delineate sources of recharge in arid climates.]

Gleick P.H. (1993). *Water in Crisis: A Guide to the World's Fresh Water Resources*, 473 pp. New York: Oxford University Press. [This source gives estimates of groundwater discharge rates to the world's oceans.]

Greene E.A. (1997). Tracing recharge from sinking streams over spatial dimensions of kilometers in a karst aquifer. *Ground Water* **35**, 898–904. [Article uses stable isotopes to develop an understanding of recharge and discharge in a problematic hydrogeological setting.]

Haggaz Y.A.S. and Kheirallah K.M. (1988). Paleohydrology of the Nubian Aquifer northeast of the Blue Nile, near Khartoum, Sudan. *Journal of Hydrology* **99**, 117–125. [Article discusses the significance of paleorecharge in an important regional aquifer located in a presently arid region.]

Hamblin W.K. and Chrstiansen E.H. (1995). *Earth's Dynamic Systems*, 8th edn., 740 pp. Upper Saddle River, NJ: Prentice-Hall. [A widely-used text that provides excellent diagrams illustrating the geological occurrence of springs.]

Heath R.C. (1984). *Ground-Water Regions of the United States*. US Geological Survey Water-Supply Paper 2242, 78 pp. Washington DC: US Geological Survey. [Provides a thorough description of groundwater "overdraft" within the Ogalala Aquifer in the High Plains region of the USA.]

Heath R.C. (1987). *Basic Ground-Water Hydrology*. US Geological Survey Water-Supply Paper 2220, 84 pp. Washington DC: US Geological Survey. [An excellent short description of the basic principles of groundwater flow.]

Huisman L. (1972). *Groundwater Recovery*, 336 pp. New York: Winchester. [Provides a comprehensive discussion of "gallery" technology (horizontal wells).]

Jacob C.E. (1950). Flow of groundwater. *Engineering Hydraulics*. (ed. H Rouse), 321–386. New York: Wiley. [Classic paper that gives the differential equation describing radial groundwater flow (discharge) to a well.]

Kenoyer G.J. and Anderson M.P. (1989). Groundwater's dynamic role in regulating acidity and chemistry in a precipitation-dominated lake. *Journal of Hydrology* **109**, 287–306. [Documents the importance of groundwater discharge in regulating lake chemistry].

Ku M.F.H., Hagelin N.W. and Buxton H.T. (1992). Effects of urban storm-runoff control on ground-water recharge in Nassau County, New York. *Ground Water* **30**, 507–514. [Discusses the effects of artificial recharge on a densely-populated island.]

McDonnell J.J. (1990). A rationale for old water discharge through macropores in a steep, humid catchment. *Water Resources Research* **26**, 2821–2823. [Article discusses the variability of the contribution of groundwater discharge to streamflow as a function of storm intensity.]

Meinzer O.E. (1927). *Large Springs in the United States*. US Geological Survey Water-Supply Paper 557, 97 pp. Washington DC: US Geological Survey [A classic paper in which springs are classified according to the magnitude of their discharge.]

O'Hare M.P., Fairchild D.M., Hajali P.A. and Canter L.W. (1986). *Artificial Recharge of Ground Water*, 419 pp. Chelsea, MI: Lewis. [Provides a concise overview of artificial recharge schemes and their effects.]

Ophori D.U. and Tóth J. (1989). Characterization of ground-water flow by field mapping and numerical simulation, Ross Creek Basin, Alberta, Canada. *Ground Water* **27**, 193–201. [Gives an excellent example of a groundwater flow system which forms the basis for Figure 3.]

Ortega A. and Farvolden R.N. (1989). Computer analysis of regional groundwater flow and boundary conditions in the basin of Mexico. *Journal of Hydrology* **110**, 271–294. [Article discusses the relationship between groundwater "overdraft" and land subsidence in the Valley of Mexico.]

Parissopoulous G.A. and Wheater H.S. (1992). Effects of hysteresis on groundwater recharge from ephemeral flows. *Water Resources Research* **28**, 3055–3061. [Article discusses the effects of antecedent rainfall conditions on recharge.]

Pearce A.J., Stewart M.K., and Sklash M.G. (1986). Storm runoff generation in humid headwater catchments 1. Where does the water come from? *Water Resources Research* **22**, 1263–1272. [Discusses the role of stable isotopes in assessing groundwater's contribution to streamflow.]

Phillips F.M., Mattick J.L. and Duval T.A. (1988). Chlorine-36 and tritium from nuclear weapons fallout as tracers for long-term liquid and vapor movement in desert soils. *Water Resources Research* **24**, 1877–1891. [Provides an important example of how tritium and chlorine-36 profiles can be used to analyze recharge in semiarid environments.]

Price M. (1998). Groundwater. *Encyclopedia of Water Resources* (eds. R.W. Herschy and R.W. Fairbridge), pp. 345–348. Dordrecht, the Netherlands: Kluwer. [A concise description of fundamental hydrogeology concepts.]

Rosen M.R., Bright J., Carran P., Stewart M.K. and Reeves R. (1999). Estimating rainfall recharge and soil water residence times in Pukekohe, New Zealand, by combining geophysical, chemical and isotopic methods. *Ground Water* **37**, 836–844. [A good example of a modern multi-method approach to quantifying recharge rates.]

Rosenau J.C., Faulkner G.L., Hendry C.W., and Hull R.W. (1977). *Springs of Florida*. Florida Bureau of Geology Bulletin No. 31, 461 pp. Tallahassee: Florida Bureau of Geology. [Provides a listing of the world's major springs.]

Schuh W.M. (1990). Seasonal variation of clogging of an artificial recharge basin in a northern climate. *Journal of Hydrology* **121**, 193–215. [Discusses some of the problems associated with artificial recharge schemes.]

Sophocleuous M. (1992). Groundwater recharge estimation and regionalization: the Great Bend Prairie of central Kansas and its recharge statistics. *Journal of Hydrology* **137**, 113–140. [Discusses the temporal variability of recharge.]

Stephens D.B. (1996). *Vadose Zone Hydrology*, 339 pp. Boca Raton, FL: Lewis. [Provides useful discussion of instrumentation and techniques for the measurement of soil water parameters, often critical to quantifying recharge rates.]

Sukhija B.S., Reddy D.V., Nandakumar M.V., and Rama. (1997). A method for evaluation of artificial recharge through percolation tanks using environmental chloride. *Ground Water* **35**, 161–165. [Provides a description of a common artificial recharge technique practiced in India.]

Tamers M.A. (1975). Validity of radiocarbon dates on ground water. *Geophysical Surveys* **2**, 217–239. [Pioneering article on the use of carbon-14 for dating groundwater.]

Todd D.K. (1980). *Groundwater Hydrology*, 2nd edn., 535 pp. New York: Wiley. [Describes the use of ancient *kanats* in the Middle East.]

Tompson A.F.B., Carle S.F., Rosenberg N.D. and Maxwell R.M. (1999). Analysis of groundwater migration in a large urban aquifer: a simulation perspective. *Water Resources Research* **35**, 2981–2988. [Provides a good description of a modern large-scale artificial recharge project.]

Tóth J. (1963). Theoretical analysis of groundwater flow in small drainage basins. *Journal of Geophysical Research* **68**, 4795–4812. [A classic article delineating groundwater flow systems.]

White W.B. (1998). *Geomorphology and Hydrology of Karst Terrains*, 464 pp. New York: Oxford University Press. [Describes groundwater recharge and discharge processes in this problematic geological setting, with particular reference to the Mammoth Cave region in Kentucky, USA.]

Wood W.W. and Sanford W.E. (1995). Chemical and isotopic methods for quantifying ground-water recharge in a regional semiarid environment. *Ground Water* **33**, 458–468. [Provides a good discussion of recharge processes in the desert southwest of the United States]

Wright A. and du Toit I. (1995). Artificial recharge of urban wastewater, the key component in the development of an industrial town on the arid west coast of South Africa. *Hydrogeology Journal* **4**, 118–129. [Provides an example of an entire municipality dependent upon artificial recharge for its water supply.]

Biographical Sketch

Seth Rose is an Associate Professor in the Department of Geology at Georgia State University in Atlanta, Georgia (USA), where he teaches courses in Hydrogeology and Aqueous Geochemistry. He received an M.Sc. from the University of Florida in Geology and a Ph.D. in Geoscience (minor in Hydrology and Water Resources) from the University of Arizona. He is also a licensed professional geologist in Georgia. His primary research interests include the utilization of chemical and isotopic parameters to better understand the mechanisms of groundwater flow and streamflow in Piedmont Province watersheds of the southeastern United States.